

GOLINTEGRATION and VEHICLE TRACHING IN TALLY ERP

Integration by GLOWIPS - Devp Unit - Delhi - NCR - India

What is GPS ally Party

The Global Positioning System satellite-based navigation system made up of a network of 24 satellites placed into orbit by the U.S. Department of Defense. GPS was originally intended for military applications, but in the 1980s, the government made the system available for civilian use. GPS works in any weather conditions, anywhere the world, day. There hours a are no subscription fees or setup charges to use GPS.

GPS Integration

Official Partners - ERP Developers

HOW IT WORKS ?

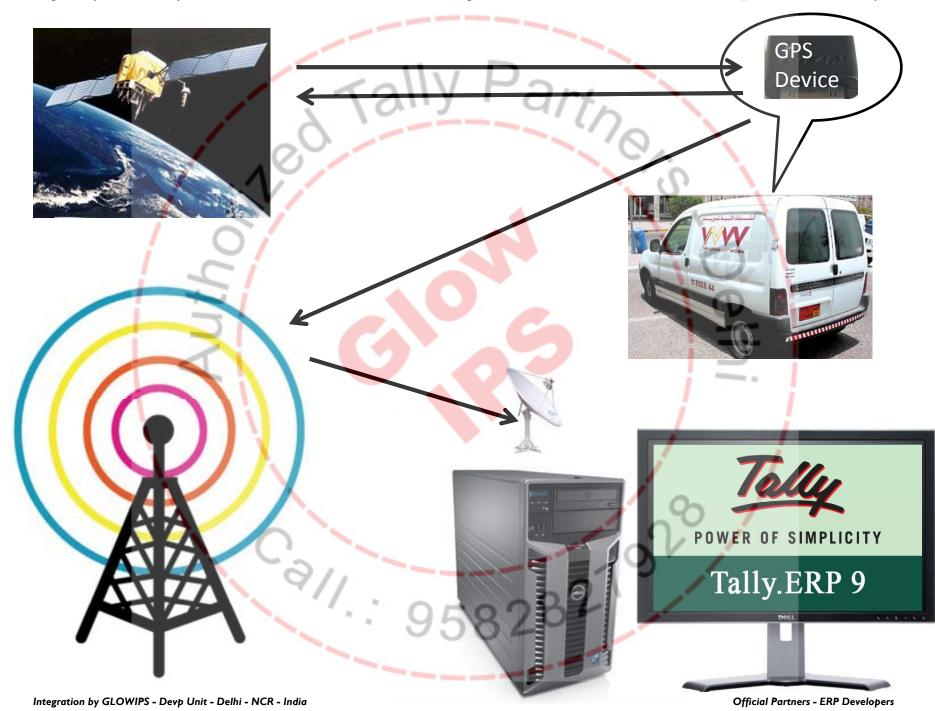
GPS satellites circle the earth twice a day in a very precise orbit and transmit signal information to earth. GPS receivers take this information and use triangulation to calculate the user's exact location. Essentially, the GPS receiver compares the time a signal was transmitted by a satellite with the time it was received. The time difference tells the GPS receiver how far away the satellite is. Now, with distance measurements from a few more satellites, the receiver can determine the user's position and display it on the unit's electronic map

Proceed to next slide...

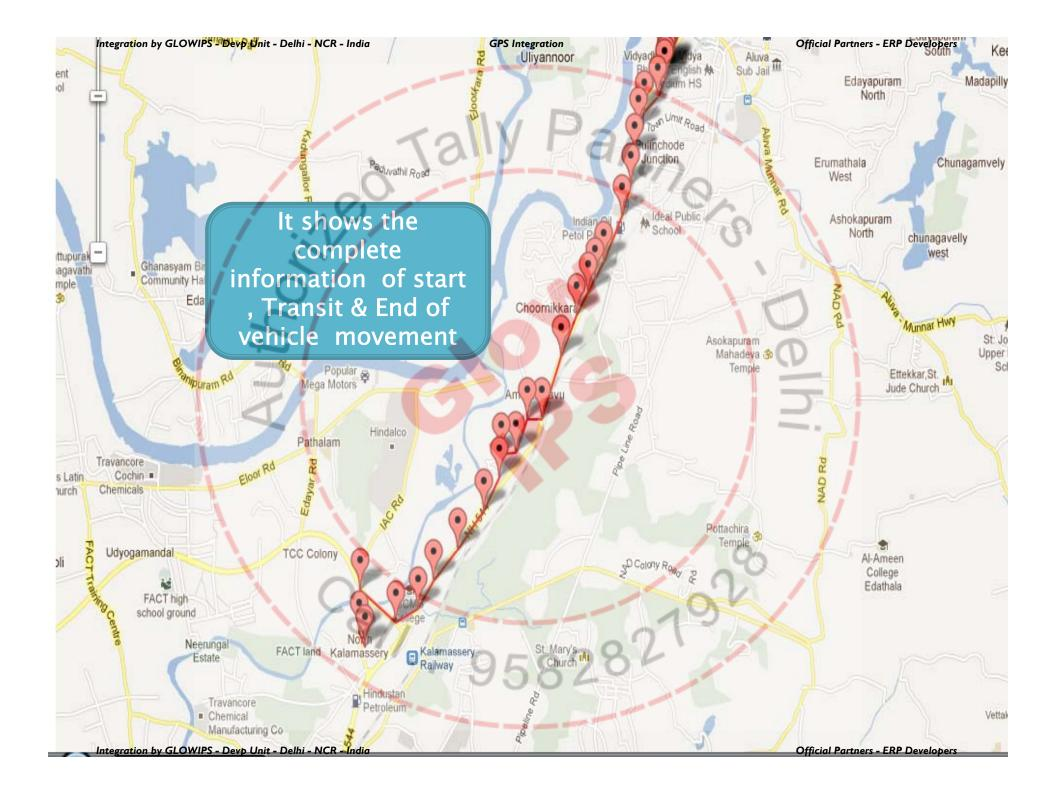
Integration by GLOWIPS - Devp Unit - Delhi - NCR - Inc

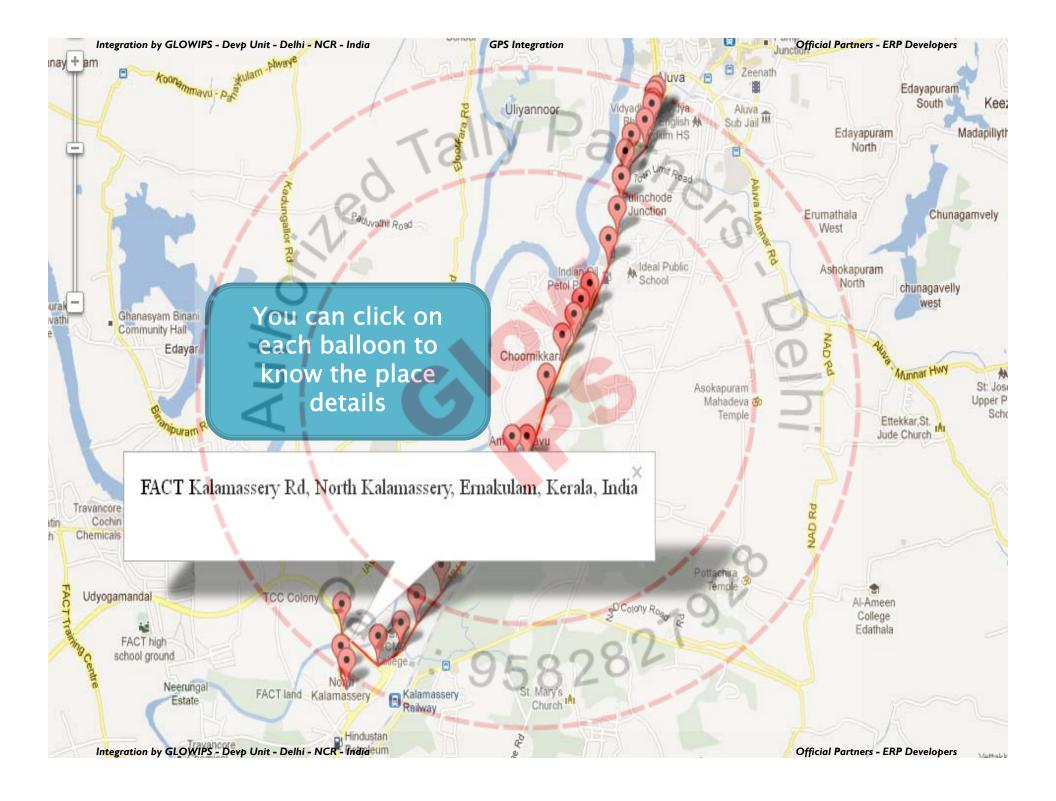
Official Partners - ERP Developers

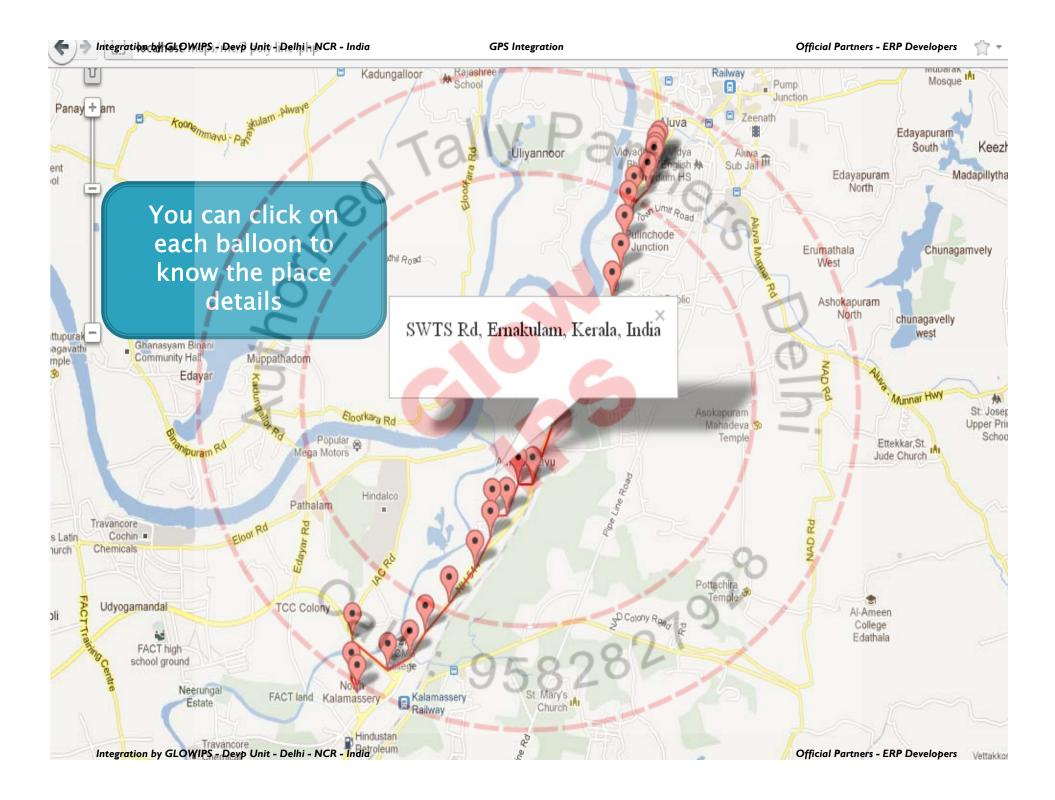
Official Partners - ERP Developers

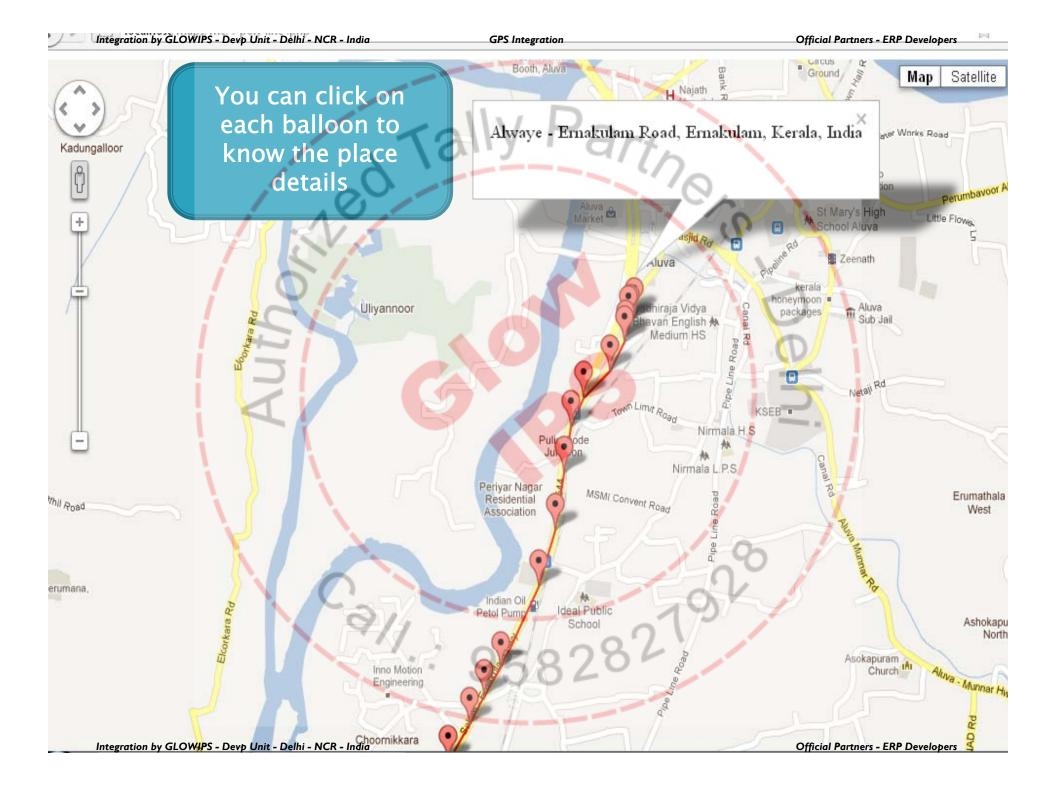












GPS-YOUR BENEFITS :

- Vehicle Tracking
- Vehicle Transit Path
- Places in Vehicle Transit
- Time and Reach of each Place in Transit
- Average Speed of Vehicle in Transit
- Provide 24x7 online Server at lower rate
- Provide 24x7 Internet Protocol at lower rate

For Enquiries :

Call: 09349931410, 9349137608, 09349931410

Or Mail to : dc@manvishonline.in

THANK YOU...

Integration by GLOWIPS - Devp Unit - Delhi - NCR - India

Official Partners - ERP Developers